



	Jo Turton Executive Director for the Environment	2006 aerial	1:1,000	W S S		
The digitised Rights of Way information should be used for guidance only as its accuracy cannot be guaranteed. Rights of Way information must be verified on the current Definitive Map before being supplied or used for any purpose.						




Lancashire	Jo Turton Executive Director for the Environment	2006 aerial	1:1,000	W S E		
The digitised Rights of Way information should be used for guidance only as its accuracy cannot be guaranteed. Rights of Way information must be verified on the current Definitive Map before being supplied or used for any purpose.						




Lancashire	Jo Turton Executive Director for the Environment	2006 aerial	1:1,000	W S E			
The digitised Rights of Way information should be used for guidance only as its accuracy cannot be guaranteed. Rights of Way information must be verified on the current Definitive Map before being supplied or used for any purpose.							




Lancashire	Jo Turton Executive Director for the Environment	2006 aerial	1:1,000	W S S		
The digitised Rights of Way information should be used for guidance only as its accuracy cannot be guaranteed. Rights of Way information must be verified on the current Definitive Map before being supplied or used for any purpose.						




Lancashire	Jo Turton Executive Director for the Environment	2006 aerial	1:1,000	W S E			
The digitised Rights of Way information should be used for guidance only as its accuracy cannot be guaranteed. Rights of Way information must be verified on the current Definitive Map before being supplied or used for any purpose.							



Lancashire	Jo Turton Executive Director for the Environment	2006 aerial	1:1,000	W S E		
The digitised Rights of Way information should be used for guidance only as its accuracy cannot be guaranteed. Rights of Way information must be verified on the current Definitive Map before being supplied or used for any purpose.						



Lancashire	Jo Turton Executive Director for the Environment	2006 aerial	1:1,000	W K E			
The digitised Rights of Way information should be used for guidance only as its accuracy cannot be guaranteed. Rights of Way information must be verified on the current Definitive Map before being supplied or used for any purpose.							



Lancashire	Jo Turton Executive Director for the Environment	2006 aerial	1:1,000	W K E			
The digitised Rights of Way information should be used for guidance only as its accuracy cannot be guaranteed. Rights of Way information must be verified on the current Definitive Map before being supplied or used for any purpose.							