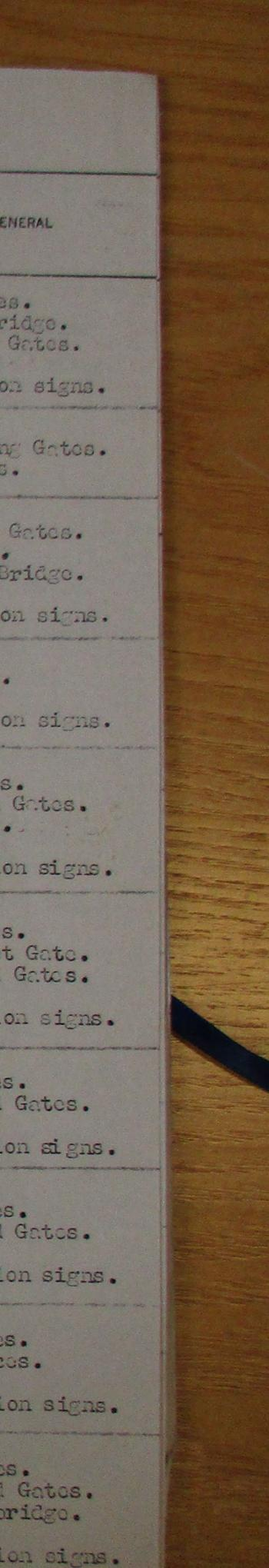
.

T.

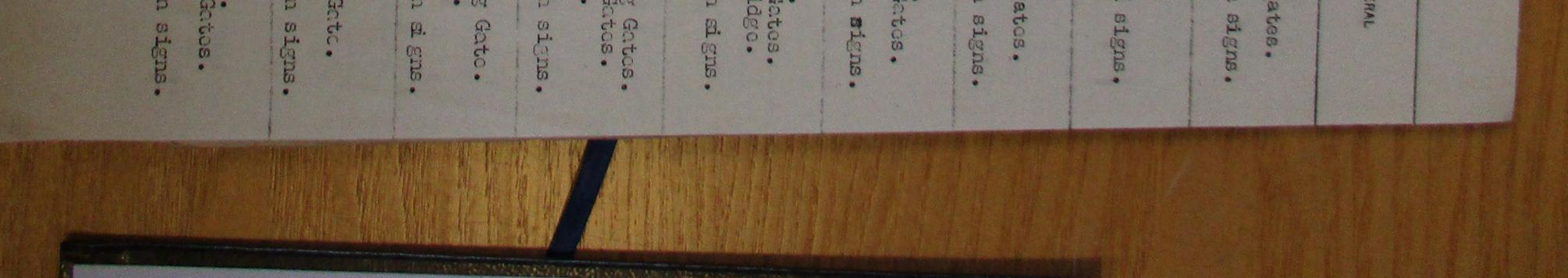
	I	ARBY URBAN.		EARBY URBAN: (conclause):					
R	EFERENCE No.	MAP REFERENCE	. DESCRIPTION OF ROUTE	NATURE OF SURFACE	APPROXIMATE LENGTH 10-46	APPROXIMATE WIDTH	GENE		
	19.	184 M 184 S S> 94 Sw	Footpath commancing at the junction with Heads Lane and proceeding southward across Path No.17 to Broad Lane at Knoll with branch to Path No.17.	Great	0.60	4º 0"	No.10 Stiles No.1 Footbrid No.2 Field Ga No direction		
	20.	184 N 5> 94 NW 52 94 SN		Grass.	1.00	41 O st	No.2 Kissing No.6 Stiles.		
	21.	184 IT.". 50 94 NW	Bridle Road commoncing at Slough Bridge and 23 proceeding eastwards to junction with Path No.22 then as a footpath eastwards to junction with Path No.16 north-west of Harden Hall.	Unnotalled. Grass.	0.555 0.26	81 011 41 011	No.4 Field Ga No.1 Stile. No.1 Cart Br: No direction		
	22.	184 MW. 5> 94 NW 5> 94 SW	Footpath commoncing at Heads Lane and proceeding northwards to Tunstead.	Grass.	0.01	41 On	No.1 Stile. No direction		
	23.	184 INT. 5> 94 52 5> 94 NW	Junction with Path No.21, thanks as a footpath	Grass.	0.23 0.77	41 O#	No.4 Stiles. No.4 Field G No.2 Seats. No direction		
2	24.	184 ITV:. 5> 94 NW	Footpath commencing at Rake Bank and proceeding south-castwards for 1,500 feat then proceeding as a bridleroad via Higher Verjuice Bank to the Urban District boundary at Dodgeon Allotment, along Stanfidge Clough Lane.	Gresses .	0.25 0.65	41 011 81 011	No.5 Stiles. No.1 Ticket No.2 Field G		
2	25.	184 MV.	Footpath connencing at end of Birch Hare Lane and proceeding south-castwards to Lower Verjuice Bank then southeastwards to junction with Path No.24 north of Old Quarries.	Grass .	0.31 0.40	81 011 41 011	No.5 Stiles. No.5 Field G No direction		
2			Footpath connencing at ABank Lane opposite Bank Farm and proceeding northwards along Mill Lane to first stile, and then as a footpath to Birch Hall Lane.	Grass and Pasture.	0.10 0.20	41 OH	No.2 Stiles. No.3 Field G No direction		
2	7.	184 MW.	Footpath commencing at Stondy Bank Lane and proceeding northwards to Red Lion Street, Earby.	Gress.	0.17	4º 0º	No.2 Stiles. No.2 Notices No direction		
28	3.	- y year purch	Footpath commencing at Rake Bank and proceeding castwords to Standridge Clough with a branch from Rake Bank northwards to Standridge Clough Lane near junction with Birch Hall Lane.	grass. Continuce over	0.45	31 0"	No.6 Stiles. No.3 Field G No.1 Footbri No direction		



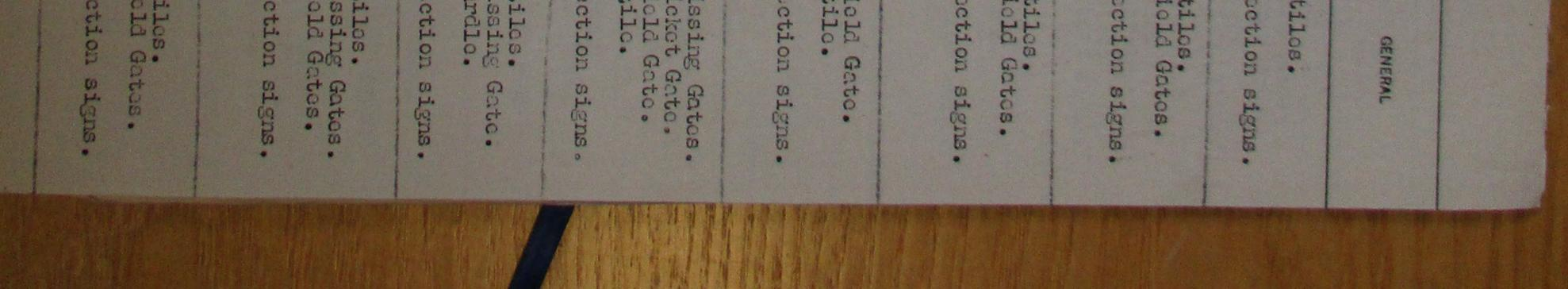
ALC: NOT	
回	
1000	
1000	
1000	
State of State	
100	
100	
A3BY	
107.00	
1000	
1000000	
3840.0	
12 6 1	
ALC: NO	
A DESCRIPTION OF	
1000	
200 2	
100 100	
1 C 4 C 1 C 1 C 1	
A 100 100 100	
Constant.	
Ci	
Statistics.	
100000	
(Property)	
B	
100	
Marcal.	
Contraction of the	
10.20	
BAN	
State -	
1000	
1000	
Part R	
10000	
N.	
Contraction of the local division of the loc	
ALC: NOT	
100 C	
1000	

			NI CONTRACT	i							W de
	37.	36.	35.	34.	2.	34.	31.	30.		REFERENCE	
-	184 IV.	167 SW. 184 WW.	167 SW. 184 WN. ≶> > 4 NW	1 de de	167 SW.	and the second sec	the second s	184 MV.	104 MM.		
	Bridle Road and footpath known as Gaylands Lanc commoneing at junction with Path No.33 at Cowgar Lanc and proceeding north-castwards to meet the branch of Path No.33 where it continues as a footpath forking by Old Quarry. Both forks terminating at the Urban District Boundary.	Footpath commonding at its junction with Path No.35 north of the Punch Bowl Inn, and proceeding west and then north to meet Path No. 35 just prior to boundary.	Footpath commencing at its junction with Path No.34 and proceeding northwards via School Fields, beneath railway to the Urban District Boundary.	Bridle Road from Booth Bridge Lane at Booth Bridge and Focceding south-westwards skirting Will Race to meet Path No.35 at Grove Shed Will	Footpeth commencing at Red Lion Street, Earby and proceeding northwards to Batty House thene to the Urban District Boundary south-east of Booth Bridge, together with a branch footpath from Batty House southwards to junction with Path No.32, near Nill Bridge.	Footpath commonding at Mire Bridge on Birch Hall Lane and proceeding eastwards alongside Dark Lane to the junction of Dark Lane and the Urban District Boundary, at Old Quarries.	W Footpath commencing at Lower Verjuice Bank and proceeding northwards to indle Field continuing to Dark Lane.	New York and Field, thence to Dark Lane at Old	NW Bridle Road conmencing at Birch Hall Lane and proceeding southwards via Standridge Clough to junction with Path No.24 and known as Standridge Clough Lane, together with branch footpath eastwards to Lower Verjuice Bank.	DESCRIPTION OF ROUTE	
Continued over	Arable.	Arable	Arrable.	Motallod.	Ashod.	Grass.	Grass. Unnetalled.	Grass	Grada	NATURE OF SURFACE	
	0.0 50 50	0.25	0.53	0.66	0.30 •46	0.60	0.16	0.36		APPROXIMATE LENGTH	IMABY
	4 @ - 0 - 0 - 1	41 Ou	4' 0"	81 011	31 01	41 OII	41 Ou 81 Ou	41 On	81 On 41 On	APPROXIMATE WIDTH	BY URPAN.
	No.3 Stilos. No.2 Field Go	No.1 Stile. No.1 Field Go No direction	No.1 Kisting No.7 Stiles. No direction	No.3 Kissing No.4 Field Ga No.2 Stiles. No direction	No.7 Stiles. No.3 Field Ga. No.1 Footbrid	No.7 Stiles. No.2 Field Ga.	No.5 Stiles. No.3 Field Gat	No.9 Stiles. No direction s	No.6 Stiles. No.3 Field Gat	GENERA	

4.12



	EARBY URBAN-				EARBY URBAIL	
REFERENCE No.	MAP REFERENCE	DESCRIPTION OF ROUTE	MATURE OF SURFACE	APPROXIMATE LENGTH	APPROXIMATE WIDTH	
38.	184 NVI.	Bridle Road from Three Acro Clough near Birch Hare Lane, north-eastwards gronsing Ho.32 to the Urban District Boundary.	(m) 10	0.17	81-011	No.2 Sti
39.	184 M. 167 St. 167 St.	Footpath commencing at Salterforth Lane, proceeding northwestwards to cross Path No.44 and then to the Urban District boundary where it turns northwards and continues to the Urban District boundary at the Skipton-Colne Main Road	Anapad .	1.25	4' 0"	
\$	184 MI. 50 24 NW. 50 24 NW	Footpath known as Hill Top Lane commencing at the railway bridge off Skipton Road and proceeding west to join Path No.44 where it continues west crossing Path No.39 to the Urban District Boundary, with a branch from Hill Top Lane northwestwards to Hill Top Farm.	Arablo.	00 Nu U	81 011 41 011	No.3 Sti No.2 Fio.
	184 MV.	Footpath commoneing at its junction with Path No.40 at the end of Hill Top Lane, running west to the Urban District boundary where it neets Path No.39 and then north-eastwards to meet Path No.40 near Old Quarry.	Arnbe	0.27	41 01	No.1 Fie No.1 Stil No direct
æ.	184 MV.	Footpath connering at Earby Crossing and proceeding north-westwards to neet Path No.44.	Gross.	0.27	41 011	No.2 Kiss No.1 Wich No.1 Fich No.1 Fich No.1 Stil
43.	184 Mi.	Footpath commoncing at Earby Crossing and Procooding west to most Path No.44 north of Hill Top Farm.	Grass.	0.25	41 01	No.2 Stil No.1 Kiss No.1 Hurd
\$	184 M.	Footpath commencing at North Holme Housing Estate and proceeding north scross Path No.39 and the junction of Paths Nos. 40 and 41 via Hill Top Farm and The Grange to meat the Urban District boundary with Path No.39, and the Urban Loop across Thornton Hall Quarry again to the Urban District Boundary.	Grass.	1.15	4 Q1	No.9 Stil No.2 Kiss No.2 Fiol No diret
÷.	184 W.	Footpath commoneing at its junction with Path No.40 at Hill Top Lane, known as North Path Lane and proceeding southwestuards to North Holme Holme Farn.	Grass	0.17	1	No.2 Stil No.2 Ficl No direct
			Containucc	285. P. 5.		



EARBY URBAN.

EARBY URBAN.

dille - m

	I have and		1		. Ha	
REFERENCE No.	MAP REFERENCE	DESCRIPTION OF ROUTE	NATURE OF SURFACE	APPROXIMATE LENGTH	APPROXIMATE WIDTH	GÈNERAL
29.	184 NW.	Bridle Road commencing at Birch Hall Lane and proceeding southwards via Standridge Clough to junction with Path No.24 and known as Standridge Clough Lane, together with branch footpath eastwards to Lower Verjuice Bank.	Grass.	0.40 0.17	81 0" 41 0"	No.6 Stiles. No.3 Field Gates. No direction signs.
30.	184 MV. SD 94 NW	Footpath commencing at Standridge Clough and proceeding north-eastwards across Path No.25 to Windle Field, thence to Dark Lane at Old Quarries.	Grass.	0.36	4 ! Qu	No.9 Stiles. No direction signs.
31.	184 MV.	Footpath commencing at Lower Verjuice Bank and proceeding northwards to Vindle Field continuing to Dark Lane.	Grass. Unmetalled.	0.16 0.15	41 011 81 011	No.5 Stiles. No.3 Field Gates. No direction signs.
32 •	184 NW. SD 94 NW	Footpath commencing at Mire Bridge on Birch Hall Lane and proceeding eastwards alongside Dark Lane to the junction of Dark Lane and the Urban District Boundary, at Old Quarries.	Grass.	0.60	4. [†] O''	No.7 Stiles. No.2 Field Gates. No direction signs.
33.	184 NW. 167 SW: SD 94 NW	Footpath commencing at Red Lion Street, Earby and proceeding northwards to Batty House thence to the Urban District Boundary south-east of Booth Bridge, together with a branch footpath from Batty House southwards to junction with Path No.32, near Mill Bridge.	Ashod.	0.30 0.46	81 Ou 31 Ou	No.7 Stiles. No.3 Field Gates. No.1 Footbridge. No direction signs.
34.	167 SW. 184 NW: SD 94 NW	Bridle Road from Booth Bridge Lane at Booth Bridge and proceeding south-westwards skirting Mill Race to meet Path No.35 at Grove Shed Mill.	Motallod.	0.66	81 011	No.3 Kissing Gates. No.4 Field Gates. No.2 Stiles. No direction signs.
35.	167 SW. 184 NW. SD 94 NW	Footpath commencing at its junction with Path No.34 and proceeding northwards via School Figlds, beneath railway to the Urban District Boundary.	Arable.	0.53	4 ! Ou	No.1 Kisling Gate. No.7 Stiles. No direction signs.
36.	167 SW. 184 NW.	Footpath commencing at its junction with Path No.35 north of the Punch Bowl Inn, and proceeding west and then north to meet Path No. 35 just prior to boundary.	Arable.	0.25	4 ! O''	No.1 Stile. No.1 Field Gate. No direction signs.
37.	184 NW. 50 94 NW	Bridle Road and footpath known as Gaylands Lane commencing at junction with Path No.33 at Cowgar Lane and proceeding north-eastwards to meet the branch of Path No.33 where it continues as a footpath forking by Old Quarry. Both forks terminating at the Urban District Boundary.	Motalled. th Arable.	0.19 0.50	8 t O'' 4 i O''	No.3 Stiles. No.2 Field Gates. No direction signs.
			Continued over	21.14		